

Tidal datums at study sites (from onsite tide gauge data), relative to NAVD88


Tidal Datum Elevations Relative to NAVD88 at Blind Slough (June, 2007 – October, 2007)




Tidal Datum Elevations Relative to NAVD88 at Coal Creek (June 2007 – April 2, 2008)




Tidal Datum Elevations Relative to NAVD88 at Millport Slough (Oct. 25, 2007 – July 27, 2008)



Tidal Datum Elevations Relative to NAVD88 at Blind Slough (Oct, 2007 – October, 2008)





Tidal Datum Elevations Relative to NAVD88 at Coal Creek (April 3 – August 9, 2008)



Tidal Datum Elevations Relative to NAVD88 at Siletz Keys (June, 2007 – October, 2007)

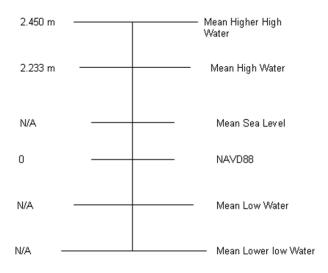
Tidal Datum Elevations Relative to NAVD88 at Siletz Keys (October, 2007 - June, 2008)





Tidal Datum Elevations Relative to NAVD88 at Yaquina Swamp (Y28), Sept. 5, 2007 – July 1, 2008

Tidal Datum Elevations Relative to NAVD88 at Hidden Creek Marsh (September, 2009 – November, 2009)



2.230 m	Mean Higher High Water
2.024 m	Mean High Water
N/A	Mean Sea Level
N/A	Mean Low Water
0	NAVD88
N/A	Mean Lower Low Water